SAT : INSAT-3D IMG 19-05-2020/(0900 to 0926) GMT IMG_TIR1_TEMP 10.8 um 19-05-2020/(1430 to 1456) IST L1C Mercator 28°N 26°N 24°N 22°N 20°N 18°N 16°N **WCB** 14°N 12°N 10°N 8°N 6°N 4°N 2°N 98°E 100°E 86°E 88°E 90°E 92°E 94°E 96°E 76°E 80°E 84°E 74°E 78°E 82°E -20 Celsius 0 -50 IMD, DELHI 10 -10 -30 -70

Legend: WCB – Westcentral Bay of Bengal

Spatial rainfall distribution: Isolated: <25%, A few: 26-50%, Many: 51-75%, Most: 76-100%

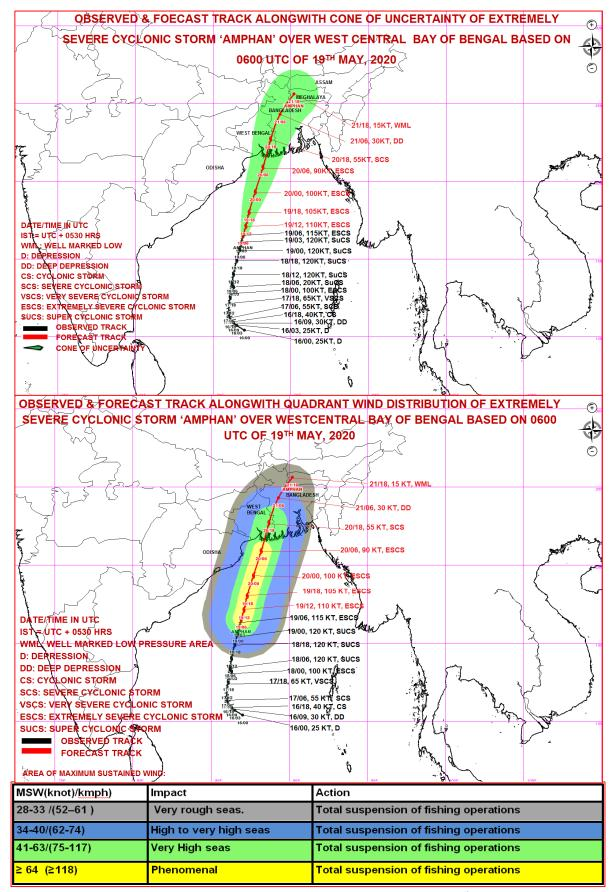
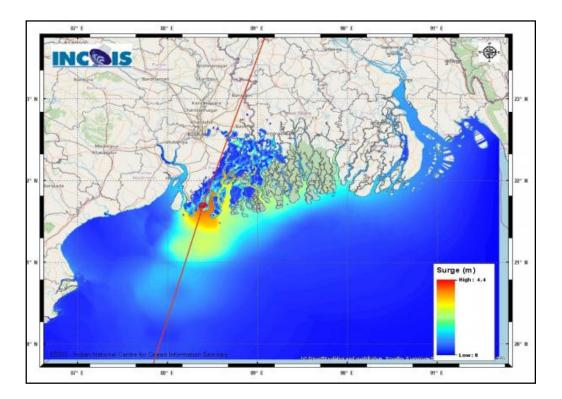


Figure: Storm Surge forecast from INCOIS issued at 1245 IST of 19th May 2020



Storm Surge of about 4-5 meters above Astronomical Tide is likely to inundate low lying areas of south & north 24 Parganas and about 3-4 meters over the low lying areas of East Medinipur District of West Bengal during the time of Landfall.

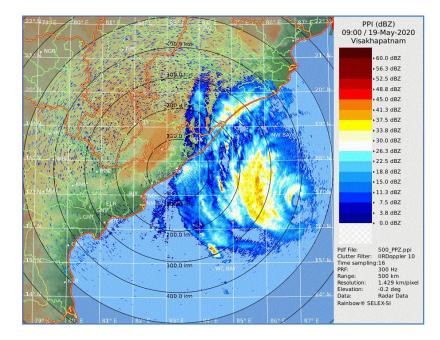


Figure: Reflectivity of Vishakhapatnam Doppler Weather Radar at 1430 hrs IST of 19th May 2020