Azadi _{Ka}

(Research Unit) Ministry of Information and Broadcasting Government of India

PRESS INFORMATION BUREAU



World Wetlands Day

With 75 Ramsar sites India has largest network in South Asia

(Ministry of Environment, Forests and Climate Change)

February 08, 2022 (Updated on August 26, 2022)


"India having the largest network of Ramsar Sites in South Asia manifests the commitment of our citizens to protect flora and fauna and live in harmony with nature."

- Prime Minister Narendra Modi

Importance of Wetlands – Global Context

Wetlands are disappearing three times faster than forests and are Earth's most threatened ecosystem. Nearly 90 per cent of the world's wetlands have been degraded since the 1700s.Since 1970,that is in 50 years — 35 per cent of the world's wetlands have been lost. Human activities that lead to loss of wetlands include drainage and infilling for agriculture and construction, pollution, overfishing and overexploitation of resources, invasive species and climate change.

This vicious cycle of wetland loss, threatened livelihoods, and deepening poverty is the result of mistakenly seeing wetlands as wastelands rather than lifegiving sources of jobs, incomes, and essential ecosystem services. A key challenge is to change mindsets to encourage governments and communities to value and prioritize wetlands.



<u>Wetlands are critically important ecosystems</u> that contribute to biodiversity, climate mitigation and adaptation, freshwater availability, world economies and more. It is urgent that we raise national and global awareness about wetlands in order to reverse their rapid loss and encourage actions to conserve and restore them. World Wetlands Day is the ideal time to increase people's understanding of these critically important ecosystems.

World Wetlands Day - Background

World Wetlands Day is <u>celebrated each year on February 02</u> to raise awareness about wetlands. This day also marks the anniversary of the Convention on Wetlands, which <u>was</u> adopted as an international treaty. This intergovernmental treaty, called the <u>Convention on</u> <u>Wetlands</u>, was adopted in the Iranian city of Ramsar in 1971 and came into force in 1975. It provides the framework for the conservation and wise use of wetlands and their resources. Since then, almost 90 per cent of UN member states, from all the world's geographic regions, have acceded to become "Contracting Parties."

Through the designation of protected areas, the implementation of effective policies and the sharing of knowledge, the Convention enables countries to take measures to protect their wetlands and to use them wisely. It has been adopted by 172 countries. Each country joining the Convention must designate at least one wetland to be included in the <u>list of Wetlands of International Importance (Ramsar sites)</u>.

The celebration of World Wetlands Day in 2022 was especially significant — as on August 30, 2021 the UN General Assembly adopted <u>Resolution 75/317</u> that established February 02 as World Wetlands Day. Besides, it was also an occasion to commemorate the signing of the Ramsar Convention on Wetlands in 1971.

<u>"Wetlands Action for People and Nature"</u> was the theme for 2022 highlighting the importance of actions to ensure the conservation and sustainable use of wetlands for human and planetary health.



Ramsar Convention

The Ramsar Convention on Wetlands the framework for provides the conservation and wise use of all wetlands through local and national actions and international cooperation, as a contribution towards achieving sustainable development throughout the world.

The Convention Strategic Plan 2016-2024 includes a series of actions that are directly related to sustainable development including water, livelihoods, biodiversity, disaster risk reduction, resilience and carbon sinks. Parties have also adopted a specific framework on water including river basin management, water allocation and ground water. The Secretariat is engaged in the Sustainable

Development Goals (SDGs), as co-custodian with UNEP of indicator <u>SDG 6.6.1</u> and <u>Goals</u> <u>14</u> and <u>15</u>. It participates actively at the meetings of the Inter-Agency and Expert Group on Sustainable Development Goals (IAEG-SDGs).

The <u>aim of the Ramsar list is</u> "to develop and maintain an international network of wetlands which are important for the conservation of global biological diversity and for sustaining human life through the maintenance of their ecosystem components, processes and benefits."

There are currently over <u>2,400 Ramsar Sites around the world</u>. They cover over 2.5 million square kilometres, an area larger than Mexico. The network of Ramsar Sites includes coastal and inland wetlands of all types. The Convention on Wetlands works to reverse wetland loss and degradation worldwide.

Wetlands in India – an introduction



Wetlands have a deep connection with Indian culture and traditions. Loktak Lake in Manipur is revered as "Ima" (Mother) by locals, whereas Sikkim's Khecheopalri Lake is popular as the "wish fulfilling lake". The north Indian festival of Chhath is one of the most unique expressions of the association of people, culture, water and wetlands. The Dal Lake in Kashmir, Khajjiar Lake in Himachal Pradesh, Nainital Lake in Uttarakhand and Kodaikanal in Tamil Nadu are popular tourism destinations. Wetlands find a mention even in Chankaya's Arthashastra, where it is referred to as "anupa," or incomparable lands, and considered sacred.¹

Wetlands receive protection from several central rules and regulations. <u>Provisions of the</u> <u>Indian Forest Act, 1927</u>, <u>the Forest (Conservation) Act, 1980</u> and the <u>Indian Wildlife</u> (<u>Protection) Act, 1972</u>, define the regulatory framework for wetlands located within forests and designated protected areas. With Prime Minister Narendra Modi making sustainability a key aspect of development, there has been an overall improvement in how India cares for its wetlands. As a result, <u>the country is now a land of 75 Ramsar Sites</u>. This is the largest network of Ramsar Sites for any country in South Asia. A Ramsar Site is a wetland site designated to be of international importance.

Millions of migratory birds flock to India, and wetlands are critical to this annual phenomenon. Ecologically dependent on wetlands, migratory waterbirds connect continents, hemispheres, cultures, and societies through their seasonal movements. Migration is a period of great vulnerability, when birds experience the highest mortality rates. The "stopover" sites provide migratory birds rest, protection from predators and inclement weather before moving on to the next leg of their journey. A diversity of wetland communities offers essential stopovers for birds. The Central Asian Flyway (CAF) is one of the nine global waterbird flyways; nearly 71 per cent of the migratory waterbirds of the CAF use India as a stopover

¹Why India values wetland conservation by Union Minister of MOEFCC, Hindustan Times, dated February 05, 2022

site. Sustaining the health of India's wetlands is thus crucial for maintaining the waterbird populations within the flyway.

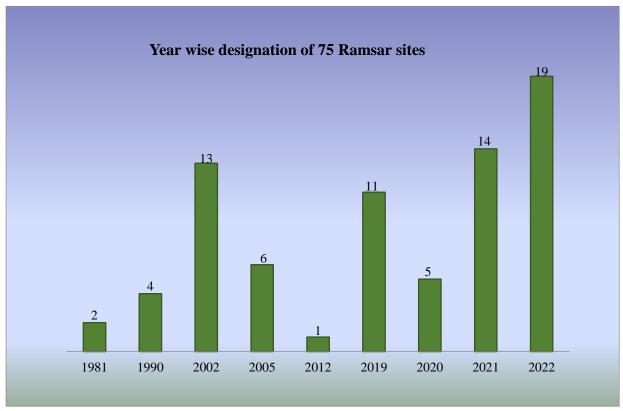
While wetlands are globally under threat for many reasons, including water drainage, pollution, unsustainable use, invasive species, deforestation, and soil erosion, India is proudly reversing the global trend of shrinking wetlands.

The <u>Ramsar convention entered into force in India on 1 February 1982.</u> The number of <u>Ramsar sites (Wetlands of International Importance) in India have increased to 75covering an area of 13,26,677 hectares in the country</u>. **India has the largest number of Ramsar sites in South Asia.**

During 2004-14, seven wetlands in India were identified as Ramsar Sites - two in Himachal Pradesh, two in Jammu & Kashmir, one in Tripura, one in Uttar Pradesh and one in Gujarat. From the year 2014 till August 2022, 49 wetlands are identified as Ramsar Sites in India.

On August 13, 2022 India added 11 wetlands to the list of Ramsar sites to make total 75 Ramsar sites in the country in the 75th year of Independence. The 11 new sites include: Four (4) sites in Tamil Nadu, Three (3) in Odisha, Two (2) in Jammu & Kashmir and One (1) each in Madhya Pradesh and Maharashtra.

Earlier <u>on August 3, 2022, India added 10 wetlands to the list of Ramsar sites.</u> The 10 new sites include: Six (6) sites in Tamil Nadu and One (1) each in Goa, Karnataka, Madhya Pradesh and Odisha.



Source

State wise list of Wetlands identified as Ramsar Sites in India (75)

| S.No | States | No of Ramsar Sites | Name of Ramsar Site |
|------|--------------------|-----------------------|----------------------------------------|
| 1 | Andhra Pradesh | 1 | Kolleru Lake |
| 2 | Assam | 1 | DeeporBeel |
| 3 | Bihar | 1 | Kabartal Wetland |
| 4 | Goa | 1 | Nanda Lake |
| 5 | Gujarat | 4 | Khijadia Wildlife Sanctuary |
| | | | Nalsarovar Bird Sanctuary |
| | | | Thol Lake Wildlife Sanctuary |
| | | | Wadhvana Wetland |
| 6 | Haryana | 2 | Bhindawas Wildlife Sanctuary |
| 0 | | | Sultanpur National Park |
| | Himachal Pradesh | 3 | Chandertal Wetland |
| 7 | | | Pong Dam Lake |
| | | | Renuka Wetland |
| | Jammu & Kashmir | 6 | Wular Lake |
| | | | Hokera Wetland |
| | | | Surinsar-Mansar Lakes |
| 8 | | | Tsomoriri Lake |
| | | | Hygam Wetland Conservation Reserve |
| | | | Shallbugh Wetland Conservation Reserve |
| 9 | Karnataka | 1 | Ranganathituu BS |
| | Kerala | 3 | Asthamudi Wetland |
| 10 | | | Sasthamkotta Lake |
| | | | VembanadKol Wetland |
| 11 | Ladakh | 1 | Tso Kar Wetland Complex |
| | Madhya Pradesh | 4 | Bhoj Wetlands |
| 10 | | | Sakhya Sagar |
| 12 | | | Sirpur wetland |
| | | | Yashwant Sagar |
| | Maharashtra | 3 | Lonar Lake |
| 13 | | | NandurMadhameshwar |
| | | | Thane Creek |
| 14 | Manipur | 1 | Loktak Lake |
| 15 | Mizoram | 1 | Pala wetland |
| | Orissa | 6 | Bhitarkanika Mangroves |
| 16 | | | Chilka Lake |
| | | | Satkosia Gorge |
| | | | Tampara Lake |
| | | | Hirakud Reservoir |

| | | | Ansupa Lake |
|----|---------------|----|--------------------------------------------|
| 17 | Punjab | 6 | Beas Conservation Reserve |
| | | | Harike Lake |
| | | | Kanjli Lake |
| | | | Keshopur-Miani Community Reserve |
| | | | Nangal Wildlife Sanctuary |
| | | | Ropar Lake |
| 18 | Rajasthan | 2 | Keoladeo Ghana NP |
| 10 | Rajastilali | 2 | Sambhar Lake |
| 19 | Tamil Nadu | 14 | Point Calimere Wildlife and Bird Sanctuary |
| | | | Karikili Bird Sanctuary |
| | | | Pallikaranai Marsh Reserve Forest |
| | | | Pichavaram Mangrove |
| | | | Koonthankulam Bird Sanctuary |
| | | | Gulf of Mannar Marine Biosphere Reserve |
| | | | Vembannur Wetland Complex |
| | | | Vellode Bird Sanctuary |
| | | | Vedanthangal Bird Sanctuary |
| | | | Udhayamarthandapuram Bird Sanctuary |
| | | | Chitrangudi Bird Sanctuary |
| | | | SuchindramTheroor Wetland Complex |
| | | | Vaduvur Bird Sanctuary |
| | | | Kanjirankulam Bird Sanctuary |
| 20 | Tripura | 1 | Rudrasagar Lake |
| | Uttar Pradesh | 10 | Bakhira Wildlife Sanctuary |
| 21 | | | Haiderpur Wetland |
| | | | Nawabganj Bird Sanctuary |
| | | | Parvati Agra Bird Sanctuary |
| | | | Saman Bird Sanctuary |
| | | | Samaspur Bird Sanctuary |
| | | | Sandi Bird Sanctuary |
| | | | SarsaiNawarJheel |
| | | | Sur Sarovar |
| | | | Upper Ganga River |
| | | | (Brijghat to Narora Stretch) |
| 22 | Uttarakhand | 1 | Asan Conservation Reserve |
| 23 | West Bengal | 2 | East Kolkata Wetlands |
| | | | Sunderbans Wetland |
| | | | |

Wetlands of India Portal - knowledge hub for use of wetlands managers and stakeholders

On October 2, 2021, MoEFCC <u>launched</u> a web portal - <u>'Wetlands of India'</u> giving details on wetlands of the country, which was launched by the Minister of Environment, Forest and Climate Change, Shri Bhupender Yadav. The portal is a single point access to all information relating to wetlands.

The portal also hosts capacity building material, data repository, videos and information for students. Importantly, a dashboard for each State and UT has been developed to access the portal and populate it with information of wetlands in their administration.

Recent Developments

1. <u>As on August 13, 2022, India has 75 Ramsar Wetlands</u>, making India the country with the highest number of Wetlands in South Asia.

2. <u>National Wetland Decadal Change Atlas prepared by the Space Applications Centre</u> (SAC), <u>Ahmedabad</u> highlights changes which have happened in Wetlands across the country in the past decade.

3. On August 14, 2021, <u>four wetlands from India got recognition from the Ramsar Secretariat</u> as Ramsar sites.

- Haryana got two Ramsar site, Gujarat got three more after Nalsarovar which was declared in 2012.
- Thol Lake Wildlife Sanctuary from Gujarat lies on the Central Asian Flyway and more than 320 bird species can be found here. The wetland supports more than 30 threatened waterbird species, such as the critically endangered White-rumped Vulture and Sociable Lapwing, and the vulnerable Sarus Crane, Common Pochard and Lesser White-fronted Goose.
- Wadhvana Wetland from Gujarat is internationally important for its birdlife as it
 - provides wintering ground to migratory waterbirds, including over 80 species that migrate on the Central Flyway. Asian These include some threatened or near-threatened species such as the endangered Pallas's fish-Eagle, the vulnerable Common Pochard, and the nearthreatened Dalmatian Pelican. Grey-headed Fish-eagle and Ferruginous Duck.



4. On World Wetland Day 2021, <u>MoEFCC announced the establishment of a Centre for</u> <u>Wetland Conservation and Management (CWCM)</u>, as a part of the National Centre for Sustainable Coastal Management(NCSCM), Chennai, an institution under the Ministry.



Bhupender Yadav 🤣 @byadavbjp

PM Shri @narendramodi ji's concern for the environment has led to overall improvement in how India cares for its wetlands. Happy to inform that four more Indian wetlands have got Ramsar recognition as wetlands of international importance.



Speaking at the launch, the Union Minister of State for Environment highlighted the importance of wetlands in providing various ecosystem services. "The dedicated Centre which is launched today would address specific research needs and knowledge gaps and will aid in the application of integrated approaches for conservation, management and wise use of the wetlands."

5. In 2020, MoEFCC took up "wetlands rejuvenation" as a transformative idea. The programme is structured around a four-pronged approach: developing baseline information, rapid assessment of

wetlands' condition using a set of parameters in the form of wetland health cards, enabling stakeholder platforms in the form of <u>wetland Mitra</u> (friend) and management planning. The programme has since been upscaled to cover over 500 wetlands.

6. <u>On World Wetland Day 2021, Ministry of Jal Shakti highlighted that Namami Gange is the first of its kind programme where Wetland Conservation is integrated with Basin Management Plan.</u>

...



Happy to share that high-altitude wetland complex in Changthang region of **#Ladakh** is recognized as wetland of international importance. The complex is a notable example of two connected lakes, the freshwater Startsapuk Tso & the hypersaline Tso Kar. Now, India has 42 Ramsar sites



PIB India and 3 others
10:58 AM · Dec 24, 2020 · Twitter Web App

268 Retweets 18 Quote Tweets 1,744 Likes

• Innovative work is done by the National Mission for Clean Ganga (NMCG) for wetland conservation linked to River Rejuvenation, which would help the entire country as a model framework.

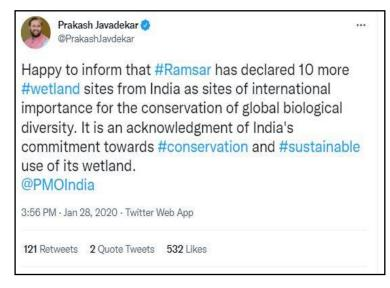
• A massive scientific and community-based programme to develop Health card and management of 10 wetlands in each of the 50 plus Ganga districts was also launched.

7. In December 2020, <u>India added Tso Kar</u> <u>Wetland Complex in Ladakh as its 42nd</u> <u>Ramsar site</u>, which is a second one in the Union Territory (UT) of Ladakh.

- The Tso Kar Basin is a high-altitude wetland complex, consisting of two principal waterbodies, StartsapukTso, a freshwater lake of about 438 hectares to the south, and Tso Kar itself, a hypersaline lake of 1800 hectares to the north, situated in the Changthang region of Ladakh, India. It is called Tso Kar, meaning white lake, because of the white salt efflorescence found on the margins due to the evaporation of highly saline water.
- The Tso Kar Basin is an A1 Category Important Bird Area (IBA) as per Bird Life International and a key staging site in the Central Asian Flyway. The site is also one of the most important breeding areas of the Black-necked Crane (Grusnigricollis) in India. This IBA is also the major breeding area for Great Crested Grebe (Podicepscristatus), Bar-headed Geese (Anserindicus), Ruddy Shelduck (Tadornaferruginea), Brown-headed Gull (Larusbrunnicephalus), Lesser Sand-Plover (Charadriusmongolus) and many other species.

8. As on January 28, 2020, <u>10 more wetlands from India got the Ramsar site tag.</u> <u>Maharashtra got its first, Punjab added 3 and UP 6 to its list²</u>.

• In a major recognition towards Government of India's effort towards conservation, restoration and rejuvenation of its wetlands, Ramsar declared <u>10 more wetland sites from</u> <u>India as sites of international importance.</u>



9. For conservation and management of identified wetlands including Ramsar sites in the country, the Centrally Sponsored Scheme of National Wetlands Conservation Programme (NWCP) was implemented till the year 2012-13. To have better synergy and to avoid overlap, the NWCP has been merged in February, 2013 with another scheme called National Lake Conservation Plan (NLCP) into a new

integrated scheme of <u>'National Plan for Conservation of Aquatic Eco-systems' (NPCA)</u> for holistic conservation of lakes and wetlands.

10. <u>India's National Wildlife Action Plan</u> (2017-2031) identifies conservation of inland aquatic ecosystems as one of the 17 priority areas, and envisages the development of a national wetlands mission and a national wetlands biodiversity register as critical interventions. In addition, integration of wetlands in river basin management has been identified as a strategy for the management of river systems.

²https://pib.gov.in/PressReleseDetailm.aspx?PRID=1600857

11. In 2017, the Union <u>Ministry of Environment, Forest and Climate Change</u> (MoEFCC) notified the Wetlands (Conservation and Management) <u>Rules under the Environment</u> (<u>Protection) Act, 1986</u> (EP Act). As per the provisions of these rules, state wetlands authorities have been constituted as the main policy and regulatory bodies within states.

12. Further, under the EP Act, coastal wetlands are protected under the <u>Coastal Regulation</u> <u>Zone (CRZ) Notification (2018)</u> and its amendments and the Island <u>Protection Zone (IPZ)</u> <u>Notification 2011</u>.

Conclusion

Wetlands are our <u>natural buffers against increasing risk of floods</u>, droughts and tropical <u>cyclones</u>. Wetlands can act as sponges, storing peak rainfall and releasing water gradually during lean season. The floods in Kashmir Valley in September, 2014 and Chennai city in December, 2015 are reminders of the ways wetland destruction can make lives vulnerable. Evidences from Super Cyclone Kalinga of 1999, Indian Ocean Tsunami of 2004 and Phailin of 2013 underline the role coastal wetlands as estuaries and mangroves can play in buffering communities from impacts of these cyclones and wave surges.

Integration of wetlands within disaster risk reduction planning can be achieved by a series of collaborative actions between wetlands managers and those responsible for implementation of disaster risk reduction actions. Assessment of wetland ecosystem health should be made a part of District level disaster planning processes. Wetland management plans should have an in-built component of disaster risk reduction to address the likely impacts of disasters on ecosystem health. Wetlands conservation and restoration should be included within the suite of actions proposed for reducing disaster risk, particularly those related to water, food and climate security. States should constitute Wetland Authorities as nodal agencies for integrated policy, planning and regulation of wetlands. Representation of Disaster Management Authorities should be undertaken to educate stakeholders from all walks of society, particularly local communities on the value of wetland ecosystems.

The Government of India accords high significance to wetlands conservation and seeks to mainstream its full range of values at all levels of developmental planning and decision-making.

Video links

- <u>https://www.youtube.com/watch?v=iHDbE5HACvg</u>
- <u>https://www.youtube.com/watch?v=3P9OoWuTBdY</u>
- <u>https://www.youtube.com/watch?v=FConE2ZgDHQ</u>

Twitter links

- https://twitter.com/byadavbjp/status/1426232561341108225
- <u>https://twitter.com/byadavbjp/status/1558291121893441536?s=20&t=_BiBo-X512iEvEPNqY8toA</u>
- <u>https://twitter.com/moefcc/status/1551882643167330309?s=20&t=7LNwylqjEFXiZGWNxBaSvg</u>

- https://twitter.com/byadavbjp/status/1551812254315585537?s=20&t=7LNwylqjEFXiZGWNxBaSvg
- https://twitter.com/PrakashJavdekar/status/1327928897665519616
- <u>https://twitter.com/byadavbjp/status/1468954855846789124</u>
- https://twitter.com/PrakashJavdekar/status/1356430594431803392

References

- <u>https://nmcg.nic.in/writereaddata/fileupload/40_Urban%20Wetlandwater%20bodiesmanagement%20g_uidelines.pdf</u>
- Why India values wetland conservation by Union Minister of MOEFCC, Hindustan Times, dated February 05, 2022
- <u>https://static.pib.gov.in/WriteReadData/userfiles/Faunal_Diversity_of_Ramsar_Wetlands_of_India_E_verion_02.02.2021.pdf</u>
- <u>https://www.un.org/en/observances/world-wetlands-day</u>
- <u>https://www.epa.gov/wetlands/what-wetland</u>
- <u>https://www.ramsar.org/sites/default/files/flipbooks/ramsar_gwo_english_web.pdf</u>
- <u>https://www.un.org/en/observances/world-wetlands-day</u>
- http://www.wiienvis.nic.in/Database/ramsar wetland sites 8224.aspx
- PIB Press Release on <u>75 Ramsar Sites in 75th Year of Independence</u> dated August 13, 2022.
- PIB Press Release on India adds 10 more wetlands designated as Ramsar sites to make total 64 sites dated August 3, 2022.
- PIB Press Release on India Designates 5 New Ramsar Sites dated July 26, 2022.
- PIB Press Release on <u>NamamiGange first program in India to link Wetland Conservation to Basin</u> <u>Management Plan</u> dated February 02, 2021.
- PIB Press Release on Ladakh's Tso Kar Wetland Complex now a Wetland of International Importance dated December 24, 2020.
- PIB Press Release on <u>'Wetlands of India' Portal, a single point access to all information relating to</u> wetlands dated October 02, 2021.
- PIB Press Release on <u>On World Wetlands Day India gets its first Centre for Wetland Conservation and</u> <u>Management</u> dated February 02, 2021.
- PIB Press Release on 10 more wetlands from India get the Ramsar site tag dated January 28, 2020.

AG/HP/RC/RN/KR/JA